

CONTENTS:

INTRODUCTION	2
SCHEDULE:	
1 DESCRIPTION	
2 ORGANIZATION	6
3 ENTRIES	
4 INSURANCE	
5 ADVERTISEMNETS	
6 IDENTIFICATION	
7 TYRES	8
8 FUEL	
9 ADMINISTRATIVE CHECKS	8
10 TECHNICAL SCRUTINEERING AND MARKINGS	9
11 SUPERSPECIAL	9
12 START OF THE EVENT	10
13 RUNNING OF THE EVENT	
14 SERVICE PARK	10
15 PROTESTS	11
16 FINAL TECHNICAL SCRUTINEERING	11
17 RESULTS	
18 PRIZES	11

INTRODUCTION

Duna Aszfalt Cup Bugac 2015. is organised by VITAL-SZIGET Kft. on 24-26. April 2015.

The event will take place in accordance with the following regulations, to which all drivers and competitors will be bound by signing the entry form:

- The FIA International Sporting Code (and its appendices),
- General prescriptions of the FIA Cross-Country Rallies,
- General prescriptions of the Hungarian Cross-Country Rallies.
- The present Supplementary Regulations and its appendices,
- Official bulletins,

Total distance: 384,34 km,

24 April 2015 **52** km, **SSS** 12 km, 25 April 2015 **232** km, **SS1** 110 km, **SS2** 110 km, 26 April 2015 **100** km, **SS3** 94 km. SCHEDULE:

SCHEDULE.			
DATE	TIME	EVENT	LOCATION
23.03.2015	10:00	Opening date for entries.	Vitál-Sziget Kft. 2230 Gyömrő,
Monday		Opening of Secretariat.	Mátyás Király u. 34/3
-			attila.csato@gmail.com
17.04.2015	18:00	Closing date for Entries.	Vitál-Sziget Kft. 2230 Gyömrő,
Friday		Closing of Secretariat.	Mátyás Király u. 34/3
			attila.csato@gmail.com
	00.00		O altra et U a ta l
11.04.2014.	09:00	Opening of Secretariat,	Gokart Hotel
Friday	00.00 40.00	Opening of Press Office.	Kecskemét, Szent László Krt.64
	<u>09:00 – 12:00</u>	Collecting of safety	
	00.00 40.00	equipment.	
	<u>09:30 – 12:00</u>		
	10.00 10.00	Distribution of roadbooks	Cokort Hotel
	<u>10:00 – 13:00</u>	Technical scrutineering,	Gokart Hotel
	14.00	First Stowards' mosting	Kecskemét,Szent László Krt.64 Gokart Hotel
	<u>14:00</u> 12:00-13:30	First Stewards' meeting Pre-start Parc-ferme	Gokart Hotel
	<u>12:00-13:30</u> 15:00	Briefing,	Gokart Hotel
	15.00	Posting of the Start List	Gokart Hoter
	16:00	Start of Leg 1.	Gokart Hotel
	16:30	Start of Leg 1.	Kunszállás
	17:00	Service	Bugac, Táltos Lovaspanzió
	19:00	Publication of the	Bugac, Táltos Lovaspanzió
	13.00	provisional results of Leg 1	
	19:30	Publication of Start List of I	
	19.30	Closing of Secretariat	<u>_eg z</u> .
		Crosing of Secretarial	
25.04.2015	08:00	Openning of Secretariat.	Bugac, Táltos Lovaspanzió
Saturday		Opening of Press Office	Bugac, Nagybugac 135.
	<u>09:00</u>	Start of Leg 2	Bugac, Kultúrház
	<u>09:13</u>	SS 1 START	Bugac
	11:40	Service	Bugac, Táltos Lovaspanzió
	13:13	SS 2 START	Bugac

<u>13:13</u> SS 2 START Bugac Bugac, Táltos Lovaspanzió 14:40 Service 17:10 Finish of Leg 2 Bugac, Kultúrház 18:30 Publication of the Bugac, Táltos Lovaspanzió provisional results of Leg 2 19:00 Publication of Start List of Leg 3

Closing of Secretariat.

DATE	TIME	EVENT	LOCATION
26.04.2015	<u>09:00</u>	Opening of Secretariat	Bugac, Táltos Lovaspanzió
Sunday		Opening of Press Office	
	10:00	START of Leg 3	Bugac,Kultúrház
	10:13	SS 3 START	Bugac
	11:45	Finish of Leg 3	Bugac, Táltos Lovaspanzió
	from 11:50	Final	
		Technical Scrutineering	g Bugac, Táltos Lovaspanzió
	13:30	Publication of Provisiona	a Bugac, Táltos Lovaspanzió
		Classification	
	14:00	Publication of Final Offic	cial Classification
	<u>14:30</u>	Prize Giving	



1 DESCRIPTION

1.1 LOCATION AND DATE OF THE EVENT:

Duna Aszfalt CUP Bugac will be held in Hungary, in Bács-Kiskun counrty, near Bugac, Bugacpusztaháza, Fülöpjakab, Kunszállás, Jakabszállás, Szank, Bócsa, Móricgát

24.04.2015

Kecskemét, Gokart Hotel: Administrative checks and Scrutineering at the designated time and for the designated vehicles, start ceremony. Superspecial: Kunszállás, Servicepark: Bugac, Táltos Lovaspanzió. Day Finish : Bugac,Kultúrház

25.04.2015

Bugac: start, Special stages: Bugac 1 - Servicepark, Bugac 2 - Servicepark. **Day Finish**: Bugac,Kultúrház

26.04.2015

Bugac: start, Special stages: Bugac 3 Day Finish: Bugac, Táltos Lovaspanzió. Prize Giving: Bugac, Táltos Lovaspanzió.

1.2 THE EVENT:

Duna Aszfalt Cup Bugac

1st round of

OPEN HUNGARIAN CROSS-COUNTRY RALLY CHAMPIONSHIP

with coefficient 2,

and 2st round of FIA CEZ TROPHY with coefficient 2, with international participants

1.3 VISA NUMBER:

MNASZ K- 157/2015.

1.4 LOCATION OF EVENT HQ:

Location: **1, H-6000 KECSKEMÉT, SZENT LÁSZLÓ KRT.64. GOKART HOTEL** GPS: N 46°52'59.19" E 19°41'44.61"

2, H-6114 BUGAC, NAGYBUGAC 135. TÁLTOS LOVASPANZIÓ

GPS: N 46°40,259' E 19°39,227

Time: SEE ABOVE AT SCHEDULE

1.5 LOCATION OF START AND FINISH:

Start Ceremony:

Location: KECSKEMÉT, GOKART HOTEL Time: 24.04.2015 16:00

1.6 LOCATION OF PRESS CENTRE:

Location: TÁLTOS LOVASPANZIÓ, BUGAC, NAGYBUGAC 135. GPS: N 46°40,259' E 19°39,227

1.7 Location of Official Notice Board:

Location: TÁLTOS LOVASPANZIÓ, BUGAC, NAGYBUGAC 135. GPS: N 46°40,259' E 19°39,227

2 ORGANIZATION

2.1 ORGANISER'S NAME:

Vital-Sziget Kft.

2.2 ADDRESS & CONTACT DETAILS:

Vital-Sziget Kft. 2230 Gyömrő, Mátyás Király u. 34/3.

Responsible for the Event: **Csató Attila** Tel.: +36 20 9 71 88 85, attila.csato@gmail.com

2.3 ORGANISING COMMITTEE:

Patron of the Event:	Mr László Szabó, Mayor of Bugac
Organising Committee :	Mr Attila Csató
Clerk of the Course:	
Chief Safety Official:	Mr István Petrovics
Secretary of the Rally:	Mrs Lászlóné Polgár
Press Relations Officer:	Dr. Rita Kónya
STEWARDS	

2.4 STEWARDS:

Stewards' Meeting: Chairman:	Mr Tibor Oroszlán
Members:	Mr István Ládi (SK)
	Mr György Selmeczi

2.5 OFFICIALS:

Clerk of the Course:	Mr László Polgár
Technical Steward:	Mr László Tüskés
Chief Technical Scrutineer:	Mr Zoltán Balla
Chief Medical Officer:	Dr. András Cseh
Chief Safety Officer:	Mr István Petrovics
Secretary of the Rally:	Mrs Lászlóné Polgár
Crews Relations Officer:	Ms Gabriella Kulcsár
Press Relations Officer:	Dr. Rita Kónya
Timekeeping:	ChronoMoto Kft.
GPS Control:	M-Info Kft.

2.6 IDENTIFICATION OF OFFICIALS AND MARSHALS:

MNASZ identification- everyone.

Chief Post Control: Red west, Timekeeper and Marshall: White west

3 ENTRIES

3.1 DATES:

Opening date for entries:	23.03.2015
Closing date for entries:	17.04.2015

3.2 ENTRY PROCEDURE:

Entry forms together with the certificate of payment should be sent to the following address:

Vital-Sziget Kft.

H-2230 Gyömrő, Mátyás Király utca 34/3. e-mail: attila.csato@gmail.com

3.3 NUMBER OF ENTRIES, GROUPS, CLASSES:

Groups announced: T1, T2, T3, T4, TH, Ch

3.4 ENTRY FEES, OTHERS:

Group T1 - T2 - T3 – T4: (without advertising x1.5)	
Group TH: (without advertising x1.5)	
Group Challenge: (without advertising x 1.5)	
Team registration:	100 €
Basic service plate per vehicle (50 m ² area):	Included in Entry fee!
Plus Service area 50 m ²	
Over 3,5 T service vehicles, service vehicle entry permis	ssion (Windshield sticker):

For a Service area up to 50m², max 2 entry permission can be purchased! Teams, who might want to enter with more vehicles, must purchase an additonal 50m² service area, with additionl 2 entry permission to purchase. Service areas requested and the number of service vehicles has to be indicated on the Entry form.

Mobile homes, Promo vehicle	60 €
Complementary compulsory liability insurance Insurance paid on the	spot!
GPS + Overtaking system rental	40 €
Caution for GPS + Overtaking system	150 €
GPS + Overtaking system installation package: you can buy it for 50 \in or y rent it for 20 \in .	ou can

On-site registration: Registration after the 'Deadline for entries' is considered on-site registration for the organizer! (150% of the entry fee). On-site entry is only possible if the crew will send their entry form to the organizer up to the entry deadline, and and 50,000 HUF -paid in advance

The entry form will only be accepted in case of confirmation of the entry fee / advance payment of the entry fee.

3.5 METHOD OF PAYMENT:

All entry fees must be transferred before the closing date of the netries to the following bank account:

Vital-Sziget Kft.

K&H Bank Számla szám: 10401093-50505557-51491006

Közösségi adószám: HU14567810

IBAN: HU55 1040 1093 5050 5557 5149 1006

SWIFT: OKHBHUHB

The entry form can only be accepted together with the certificate of payment of the entry fee. Entries after the closing date of the entries will be considered as "Entry on spot" (150%). With the signing the entry form of particular race, contestants agree that GPS system operator give their data to the organizer, leader of the race and the TRSZB.

4 INSURANCE

According to INSURANCE INFORMATION 2015.

5 ADVERTISEMNETS

5.1 ADVERTISEMENTS:

- 1. 2 pcs Start number with advertisements of the CCR Committee
- 2. 2 pcs Advertisement plates (containing:)
- 3. 1 pc Rally plate (43x21cm)
- 4. 2 pcs (25x10cm) windscreen sticker

Others: in Bulletin!

6 IDENTIFICATION

MNASZ (ASN) General Prescriptions Art. 15. Rally plates, names of driver and codriver(s), ID card.

7 TYRES

MNASZ (ASN) General Prescriptions Art. 12

8 FUEL

Commercially available fuel must be used which cannot contain water and additives other than commercially available and not increasing the octan number. Refuelling at fuelling stations mentioned in roadbook.

9 ADMINISTRATIVE CHECKS

9.1 LOCATION: H-6000 KECSKEMÉT, SZENT LÁSZLÓ KRT.64 GOKART HOTEL

9.2 TIME AND SCHERDULE:

24.04.2015

9:30 - 12:00

Safety equipment must be collected before the administrative checks. (M-Info)

9.3 DOCUMENTS TO BE PRESENTED:

- Entrant and competitor licences
- Driving licences
- Vehicle registration documents
- Car insurance policy
- Start permission (if needed)
- Authorisations

10 TECHNICAL SCRUTINEERING AND MARKINGS

10.1 LOCATION: H-6000 KECSKEMÉT, SZENT LÁSZLÓ KRT 64. GOKART HOTEL

ANY MEMBER OF THE TEAM CAN TAKE THE VEHICLE TO THE TECHNICAL SCRUTINEERING.

Height of 120 meters above sea selective sections.

10.2 TIME AND SCHEDULE:

24.04.2015

10:00 - 13:00

10.3 PARC FERMÉ:

Following the technical scrutineering, each vehicle must be set in Parc Fermé for the starting preparation **24.04.2015.** between **12:00 and 13:30** See 12.1.

10.4 REQUIREMENTS AT TECHNICAL SCRUTINEERING:

- Vehicles must be presented with all start numbers, rally plates, and advertisements fixed properly on the designated place.
- Tracking equipment and inter-vehicle signalling system installed and operable,
- All personal safety equipment (eg.: helmet, fireproof clothing, gloves, FHR, fireproof underwear, etc.) must be presented.

10.5 SAFETY REQUIREMENTS:

It is obligatory for all competitors to use the GPS tracking and inter-vehicle signalling system (M-Info). System must be rented before administrative checks.

11 SUPERSPECIAL

LOCATION: KUNSZÁLLÁS

TIME: 24.04.2015 16:30

It is compulsory to take part in the superspecial!

Start position selection for day 2:

Start order of 25. 04. 2015, will be published on the basis of the SSS result, taking into account the first five chosen starting place according to the Supplementary Regulation. Choosing the Starting Position takes place at the Start

Ceremony on 24.04.2015. 18.30h Bugac, Táltos Lovaspanzió

12 START OF THE EVENT

12.1 PRE-START PARC FERMÉ:

LOCATION:	H-6000 Kecskemét, szent L	ÁSZLÓ KRT. 64	GOKART HOTEL
TIME:	24.04.2015	12:00-13:30	

12.2 BRIEFING: (COMPULSORY)

LOCATION: H-6000 KECSKEMÉT, SZENT LÁSZLÓ KRT. 64 GOKART HOTEL TIME: 24.04.2015 15:00

12.3 PUBLICATION OF START LISTS AND START TIMES: According to Schedule.

12.4 START CEREMONY / OFFICIAL START:

LOCATION: H-6000 KECSKEMÉT, SZENT LÁSZLÓ KRT. 64 GOKART HOTEL TIME: 24.04.2015 16:00

13 RUNNING OF THE EVENT

13.1 DISTRIBUTION OF ROADBOOKS

At administrative checks.

13.2 DISTRIBUTION OF TIME CARDS, CHANGE OF TIME CARDS

Time cards will be issued before the Start of each Leg and must be submitted to the marshals at the Finish of each Leg.

Time cards will be changed on Saturday the Regrouping.

13.3 LIMITED DELAY

Maximum delay between two TC is 30 minutes per Leg. Delay exceeding this limit will result in exclusion.

13.4 FIXED PENALTY

On Leg 2 there is Regrouping so it is possible to rejoin the event during the day respecting the additional rules in the General Prescriptions of the Hungarian Cross-Country Championship.

13.5 EARLY CHECK IN AT THE END OF EACH LEG:

At the end of each Leg at the TC at the entry of Parc Fermé competitors can check in ahead of time without penalty.

13.6 PARC FERMÉ:

Between the Legs (for the night) race vehicles must be placed in the Parc Fermé. Location: BUGAC, KULTÚRHÁZ

13.7 FALSE START

Vehicles that are unable to Start on a Special Stage by themselves – according to Art. 41.1 of General Prescriptions – must be removed from the Control Zone.

14 SERVICE PARK

1.1 **14.1 Location:** TÁLTOS LOVASPANZIÓ, BUGAC, NAGYBUGAC 135.

GPS: N 46°40,259' E 19°39,227

14.2 OTHERS:

Refuelling and washing in the Service Park area is prohibited. Filling stations and Carwashes are indicated in the Itinerary for each Legs.

Entry will be permitted only to Service Vehicles showing the Service Plates. Accompanying team cars can enter only by purchasing a 10.000 HUF sticker at the Administrative Checks.

Using a min 5x4m protector canvas under the racing vehicles is mandatory. Each service team has to ensure that after carrying out their activities on the site, they do not leave any pollutants. They will be checked by the technical supervisors, and not complying will entail a 50.000 HUF fine.

The Organizer calls the attention of the participants, that the Service Park is not guarded at night time!

15 PROTESTS

Protest fee: General: HUF 100,000 Technical: HUF 100,000

16 FINAL TECHNICAL SCRUTINEERING

Location:	H-6114 Bugac, Nagybugac 135. Táltos Lovaspanzió
TIME:	26.04.2015 from13:30

17 RESULTS

17.1 PUBLICATION OF PROVISIONAL CLASSIFICATION:

Location:	H-6114 Bugac, Nagybugac 135. Táltos Lovaspanzió
TIME:	26.04.2015 13:30

18 PRIZES

18.1 PRIZEGIVING:

Location:	H-6114 Bugac, Nagybugac 135. Táltos Lovaspanzió
TIME:	26.04.2015 14:30
	Absolute 1-3 - cup

Categories 1-3 - cup

VISA NUMBER: MNASZ K-157/ 2015.

Mr Imre Varga Cross-Country Rallye Committee



Rallyinfo.hu - Technical description of the operation of the GPS system V1



Pic. No. 1.: GPS box Sizes: 115x90x55mm Weight: 340g + pipe clamps 110g

General operating principle of GPS measurements:

The GPS is an advanced positioning system for three-dimensional position determination, timing and velocity measurements can be carried out by land, sea or air. Accuracy is typically of the order of meters, but the environmental conditions can affect significantly. In the sky from the flat graund there are 7-25 satellites visible at the same time, of which for positioning at least three, for the height above sea level one additional satellite is necessary for determination. The GPS satellites are broadcasting at six frequencies. Each satellite broadcasts spread spectrum signal which may be "pseudo-random noise" called for.

The positioning is based on the theory of analytic geometric methods. The satellite positioning system is based on timing recycle distance measurement. Since we know the velocity of radio waves, and we know the date of issue and receipt of radio waves, can be determined based on the distance of the source of these. Int he three-dimensional space knowing the exact measured distance from three known positions we are able to determine the position. Measuring the distance with other satellites we are able to improve this value.

Cause A significant distortion in the system can be causd by the effect of atmospheric to the radio waves. At the description of the calculations we assumed that to simply calculate with the distance = rate x time formula. This is true, but that the speed of radio waves are only constant int he vacuum pressure.

Evaluation of data

The evaluation of uploaded data can be determined inf two different ways.

Initial assessment of the competition supervision interface, real time data available online. This means the data that the device has been uploaded to the central database and downloaded online, analyzed by the supervisory program. The yet uploaded,or not yet analyzed data will be carried over in the subsequent analysis. Not uploaded data case occurs when the device is in the absence of strenght of GSM signal, and can not upload data to the central database. In the case where the data is available online in the database, but local network is busy or the downloads has interrupted due to bad network relationship, then the analysis of loss data only partially can take place online.

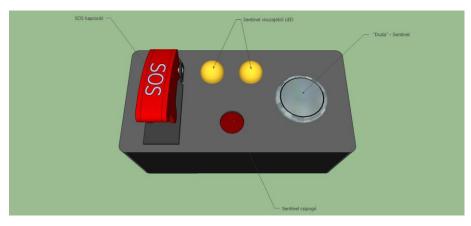
Alternate method is retrospective data analysis. In this case, the data collected what has been received by a specified time interval sets the database to a file, and the data can be evaluated from point to point.

Sentinel function

The device has a frequency of 433 MHz using radio module, which is broadcasting the data of an encoded in advance "bagpipe" and SOS functions corresponding sets of data, for the tools staying in range.The range distance can be greatly affected by ambient atmospheric conditions and terrain. The device has adjustable transmission power. This value is not possible adjustable during the race. Currently, the Sentinel has two functions:

-"Toot" function, which indicates the overtaking intent of a Sentinel equipped car up to 100m distance. Pressing the SOS button, placed int he box, a red LED indicates the start, which lasts for 5 seconds. In the event that the other device receives the sent signal, then this confirms to the sending device and the server uploads the signal, and at the same time, in the overtaked vehicle's SOS panel's LED will lit blue with a beep sound (continuous), and in the overtaker's vehicle the LED color changes from red to blue light, no beep sound here. The indicator remains on the overtaked's vehicle for 10 seconds. Then, each signal is switched off until a next signal.

-Send SOS signal devices within range. This feature will be active if on the SOS panel, the SOS switch is turned on. Send the device continues the signal, until the SOS switch is turned on. In the case where a device receives the SOS signal , on the SOS panel the red and blue LED will blink, with a pulse (0.5 s) alarm signal, as long as is still within range. This feature requires a power supply operation.




Pic. No. 2.: SOS Panel Sizes: 95x48x67mm Weight: 120 g

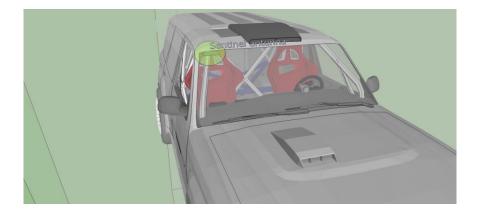
Tool installation

- SOS panel, Sentinel antena placement: Previously purchased SOS panel's red and black wires with the 2poled TMWS2T connector must be connected to the 5A fuse mating port (horizontal shoe positive, vertical shoe negative polarity), 15 poled connector's end has to be wired with the right B column. SOS panel should be placed on the dashbord in such a way that both the driver and the navigator can reach. The adhesive antenna supplied shall be affixed to the top right corner of the windshield horizontally, the end of the cable wired to the right-hand column B.

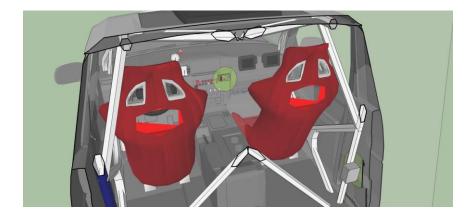
- Installing the device: The device received at the Administrative check must be connected to the previously purchased and installed SOS panel and Sentinel antenna. The device must be fixed in the right column B with 2 clamps so that the device does not move and the visibility ensured.



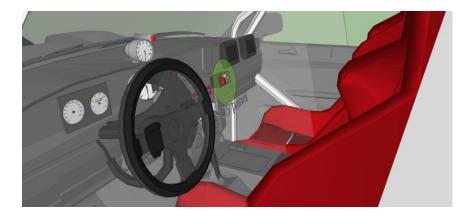
Pic. No. 3.: How to install 1.4



Pic. No. 4.: How to install 2.4



Pic. No. 5.: How to install 3.4



Pic. No. 6.: How to install 4.4

-To verify the functionality of the device will take place at the Technical Scrutineering . -At the end of the race the device should be returned to the colleagues, where the deposit will be repayed. In case if the device has any problem, until identifying the problem, the competitor is entitled to the deposit only after a corresponding deduction.

More info: +36302413111 - Marton Zsolt